

Cambridge International Examinations Cambridge International Advanced Subsidiary and Advanced Level

GEOGRAPHY

Paper 2 Advanced Physical Options INSERT

9696/22 October/November 2014

1 hour 30 minutes

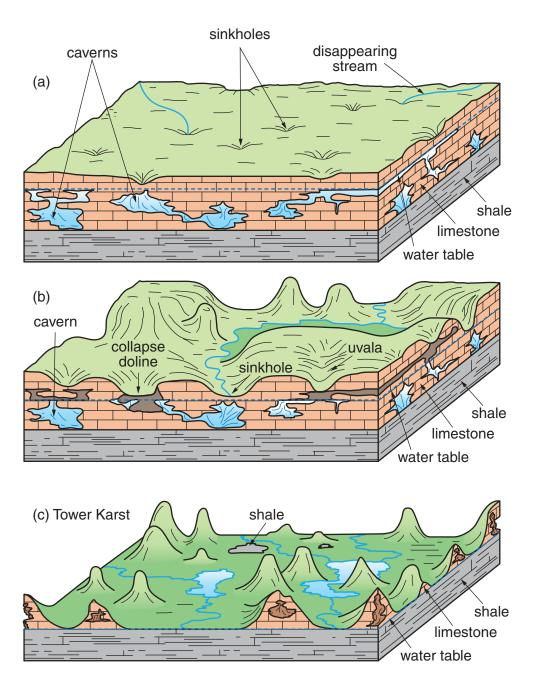


READ THESE INSTRUCTIONS FIRST

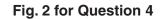
This Insert contains all the Figures and the Photograph referred to in the questions.

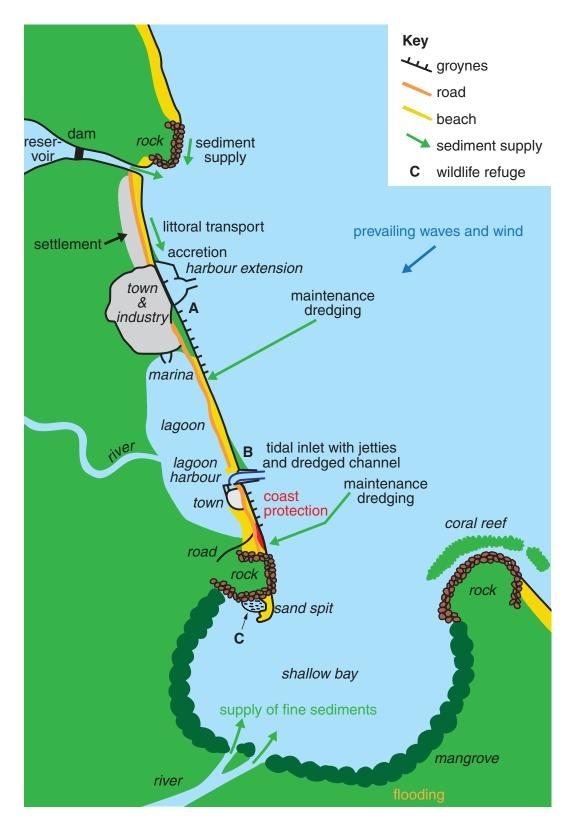
This document consists of 5 printed pages and 3 blank pages.

Fig. 1 for Question 2



Stages in the development of karst landforms in an area of tropical limestone



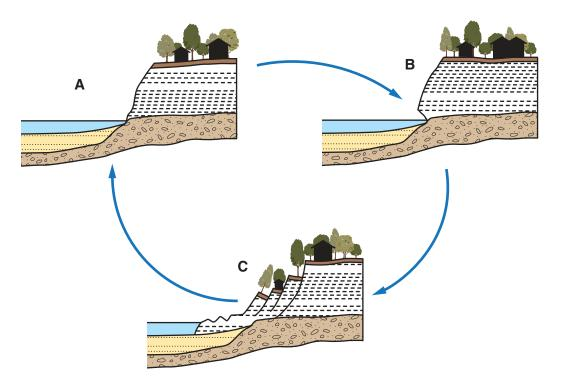


Coastal sediment cell subject to shoreline management

Fig. 3 for Question 5

4

The development of a landslide on a cliff or river bluff




https://xtremepape.rs/

Photograph A for Question 7

5

Vegetation in an area of a hot and dry climate



BLANK PAGE

BLANK PAGE

BLANK PAGE

Copyright Acknowledgements:

Question 2Fig. 1Question 4Fig. 2Question 5Fig. 3Question 7Photograph A

© http://go.owu.edu/~jbkrygie/krygier_html/geog_111/geog_111_lo/geog_111_takehome.html © http://www.townplanning.sabah.gov.my/iczm/Reports/Shoreline%20Management/mst21.jpg Adapted from: © http://www.maine.gov/dacf/mgs/hazards/landslides/facts/landslide.htm © Jacques Jangoux 2007.

Permission to reproduce items where third-party owned material protected by copyright is included has been sought and cleared where possible. Every reasonable effort has been made by the publisher (UCLES) to trace copyright holders, but if any items requiring clearance have unwittingly been included, the publisher will be pleased to make amends at the earliest possible opportunity.

Cambridge International Examinations is part of the Cambridge Assessment Group. Cambridge Assessment is the brand name of University of Cambridge Local Examinations Syndicate (UCLES), which is itself a department of the University of Cambridge.

© UCLES 2014

9696/22/INSERT/O/N/14